
Drone Wisdom

Commercially Available UAS

"We know where we are going, and we are on our way!"
RADM Moffett, USN, Medal of Honor Recipient & Architect of Naval Aviation 1920

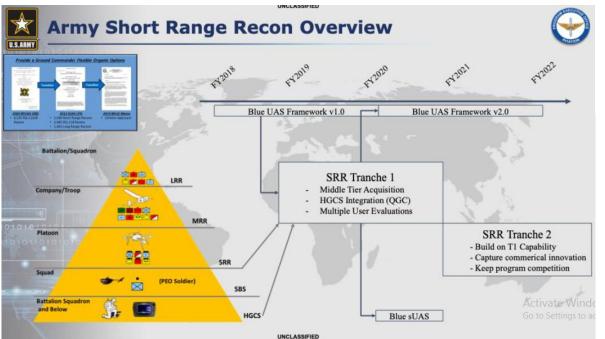




NASA – Blue UAS, Buy American, Commercially Available

Evolution

- The History Using DOD Lessons Learned
- Requirements and Capabilities
- The Threat
- Buy American
- Commercially Availability



BLUE SUAS CONFIGURATION

Leverage Army Program of Record investments to develop interagency solution

Features

- Open architecture: avoids vendor lock and allows simple integration with ground controller of choice
- Compliant with FY20 NDAA Section 848 and Trade Agreements Act
- DoD cyber validated: ATO to be granted for all 5 configurations
- Configurations available in ISM/DoD frequency bands
- Optional mission planning & photogrammetry/mapping SW



| Specifications | Capabilities |
|----------------------|--|
| Operational Range | 3+ kilometers |
| Flight Endurance | 30+ minutes |
| Environmental Rating | Flies through dust and rain (IP53) |
| Assembly Time | 2 minutes or less |
| Take-off Weight | Less than 3 lbs |
| Payload | High Resolutions Day/Night Stabilized Optics |
| Architecture | Built around an open source protocol (MAVLink) \ |

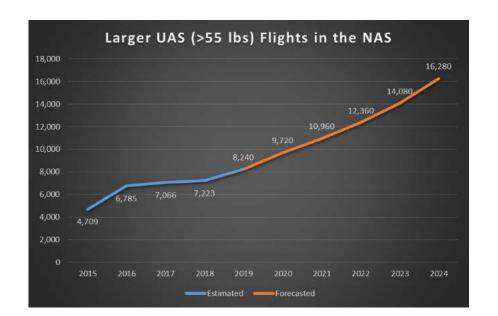


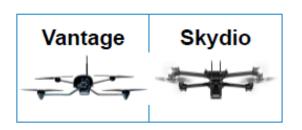


NASA – Blue UAS, Buy American, Commercially Available

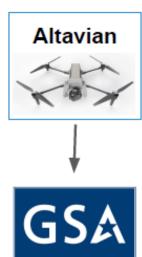
Path Forward

- Not a UAS Problem, It is a consumer electronics problem!
- The Waiver Process is Available
- Numerous Platforms Coming
- Approved Parts Lists
- Mission Expansion into Larger UAS









Top COA Applications

- Real Estate
- Construction
- Infrastructure
- Advertising
- Filmmaking
- Agriculture
- Events
- Emergency Management

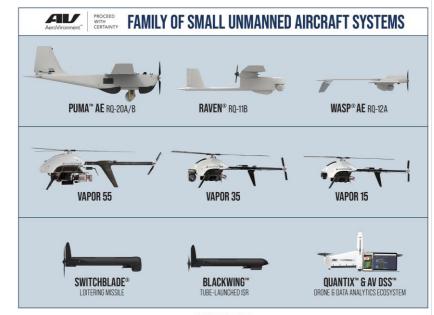


NASA - Blue UAS, Buy American, Commercially Available

Additional Considerations

- Easily available
- AUVSI UXS Database
 <u>https://www.auvsimembers.org/eweb/dynamicpage</u>
 <u>aspx?webcode=PlatformHome&site=platformdb</u>
- ~ 3700 platforms across 1350+ companies, ~ 1360 platforms from US Companies









| ExEye |
|-----------------------|
| GoPro Karma |
| Indago 3 |
| MITRE Mini Quad |
| Nibbler |
| Nibbler 2.0 |
| Nibbler 3.1/ Sneebler |
| Parrot Anafi |
| Pegasus III |
| Phoenix ACE XL |
| Shield Al Nova |
| Skydio R1 |
| Skydio R3 |
| Skyfront Perimeter |
| SMUAS |
| Yuneec Typhoon H |
| Fixed Wing UAS |
| Gatewing X100 |
| Parrot Disco |
| SenseFly eBee |
| SenseFly eBee X |
| Storm |
| Zeta Sky Observer |
| Zipline |
| |



UAS Regulatory Structure Risk Based Approach

Increasing risk to public / mitigations / requirements

Part 21 "Permit to Fly" **Pending Rule**

Airworthiness Certification Industry Standards Operating Limitations Size/Energy

14 CFR 21.17(b) Special **Class Type Certification**

Airworthiness Certification Production Approval/PC Design Approval/TC **Customized Standards Operating Limitations** Size/Energy

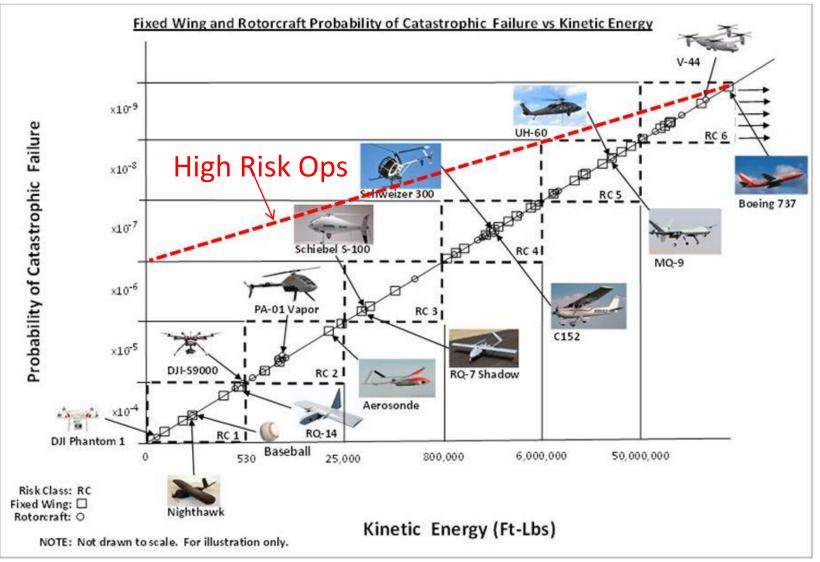
Part 107, Small UAS

Operating Limitations Size / Energy



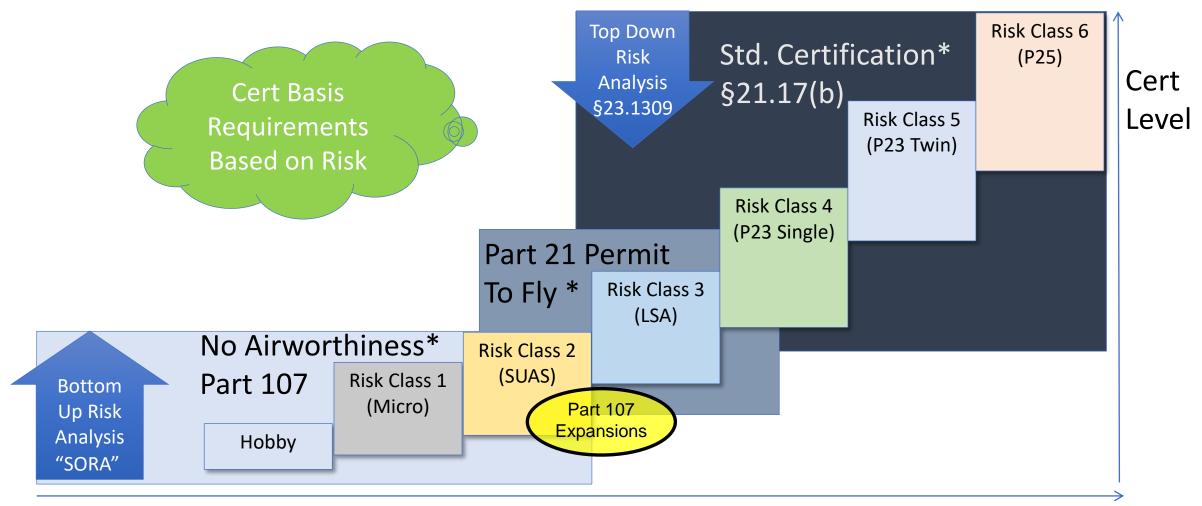
FAA UAS System Safety Targets – Initially Energy Based

- For Applicability of Airworthiness & Design Requirements
 - RC1 and RC2, Small UAS (Open, Part 107)
 - RC2 and RC3, Mid-Sized (Specific, Permit to Fly)
 - RC4 to RC6, Large UAS (Certified, Std. Cert)
- Does Not Set "Operational Safety""
 Target





Resulting Risk-Classes Overlaid with Rules



Risk to Public

- Dependent Upon Operational Integration
- LSA Light Sport Aircraft



Risk-Based Operational Classification Strategy

 For Applicability of Operational Requirements - Address Operational Risk Exposure While Avoiding a "Zero-Risk" Mentality

Increasing Level of FAA Rigor



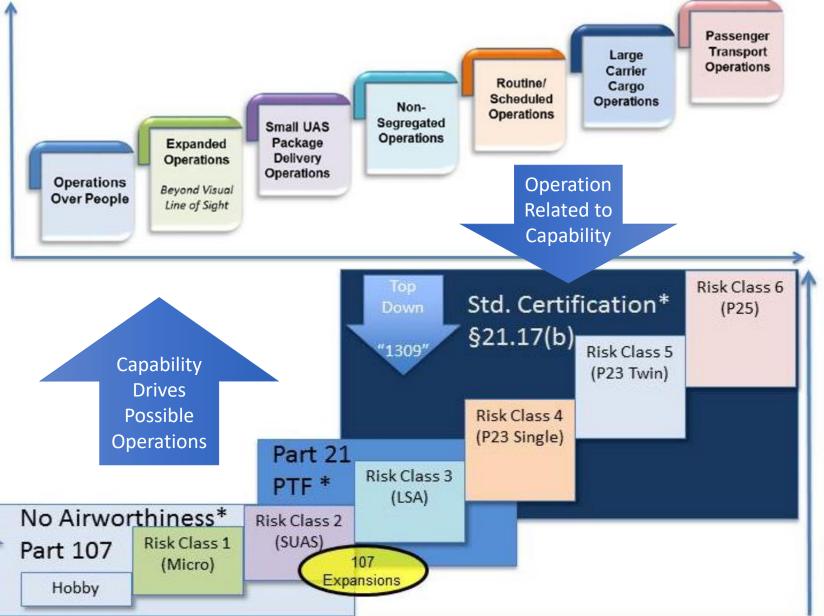


The Two Classifications Are Notionally Related

- "Typical Use-Case" Related to Size, Capability, & Performance
- Level of Integration sets
 Requirements, Level of FAA
 Oversight, and Involvement in
 Tactical Operation

Up

"SORA"



NASA – UAS and Underserved local community involvement Breakout

Using UAS in local community involvement – Government and Beyond

- With no limitations, what would you like to achieve with a UAS in the next 5-10 years?
- What is preventing you from achieving this and are UAS essential for its accomplishment?
- How can NASA help to remove these limitations?

Introduction and Resources

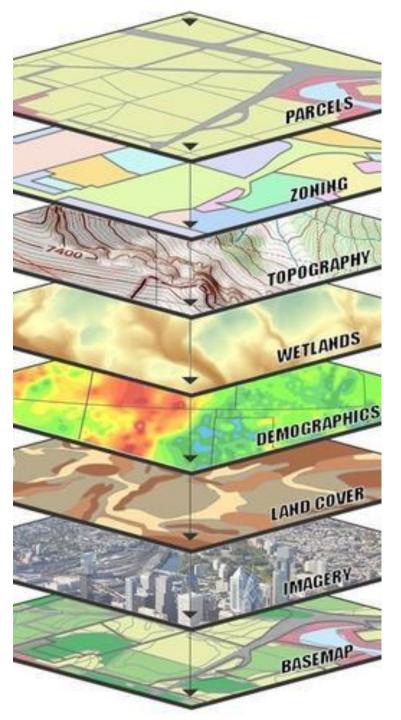
- Federal Tribal Interest Group for Unmanned Systems
- The NOAA Tribal Relations Website is: https://www.legislative.noaa.gov/tribalrelations.html
- The BIA Tribal Climate Resilience Program website is: https://www.bia.gov/bia/ots/tribal-climate-resilience-program
- The Executive Order On Advancing Racial Equity and Support for Underserved Communities Through the Federal Government specifically action items to address. (See Section 10)

Executive Order On Advancing Racial Equity and Support for Underserved Communities Through the Federal Government

NASA – UAS and Underserved local community involvement

Executive Order On Advancing Racial Equity and Support for Underserved Communities Through the Federal Government (Jan 2021)

- The head of each agency, or designee, shall conduct such review and within 200 days of the date of this order provide a report to the Assistant to the President for Domestic Policy (APDP) reflecting findings on the following:
- (a) Potential barriers that underserved communities and individuals may face to enrollment in and access to benefits and services in Federal programs;
- (b) Potential barriers that underserved communities and individuals may face in taking advantage of agency procurement and contracting opportunities;
- (c) Whether new policies, regulations, or guidance documents may be necessary to advance equity in agency actions and programs; and
- (d) The operational status and level of institutional resources available to offices or divisions within the agency that are responsible for advancing civil rights or whose mandates specifically include serving underrepresented or disadvantaged communities.



Our Vision is to be a leader in UXS...

Native Americans have always been connected to nature, the environment and surroundings.

With drones and the IoT we will be more connected then ever at sea, in the air and on land the possibilities are endless. We will be there!

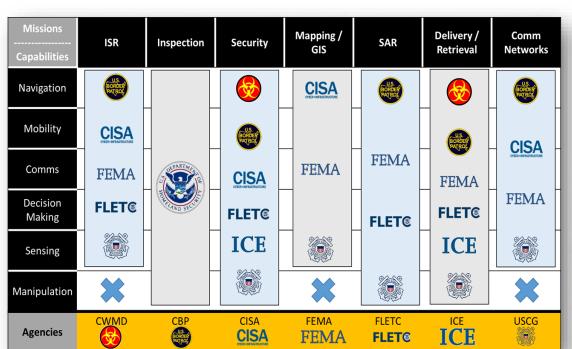




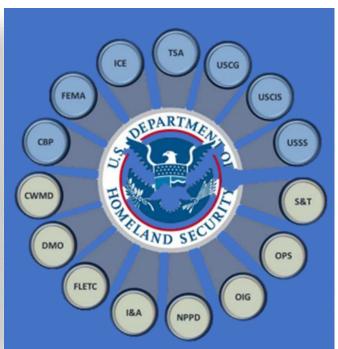



UAS Solutions – Getting Started

- User (requirements) understanding
- First Responder First Net Integration with AT&T
- Data management, ML and Al
- Package & PPE delivery FAA UAS IPP
- Infrastructure inspections border wall, coastal, tunnel, power lines, bridges, cellular towers, etc.
- Do you need your own air force? What part of it?











Cherokee Nation UAF FAA UAS IPP & Beyond – Pilot Shortage



- Once size does not fit all when it comes to the level safety systems complexity required.
- Higher risk activities will require more complex safety systems and certification.
- The three levels of certification are directly proportional to the level of safety system requirements.



Parting Gifts

Big Data Expert in the "Drone Age." Take a look: www.u.

Sophisticated UXS Operations: https://www.youtube.com/watch?v=M2WjYkyaJL8

Expertise in protecting the C6 – Cyber & Counter-UXS

Data Management including ML & Al

Flight Safety International - Tribal Discount





John "J.C." Coffey

Executive Director, Unmanned Systems
Cherokee Nation Federal
John.Coffey@cherokee-Federal.com

CHEROKEE NATION
Businesses

904-923-1709 © 2017 Cherokee Nation Businesses . All Rights Reserved.